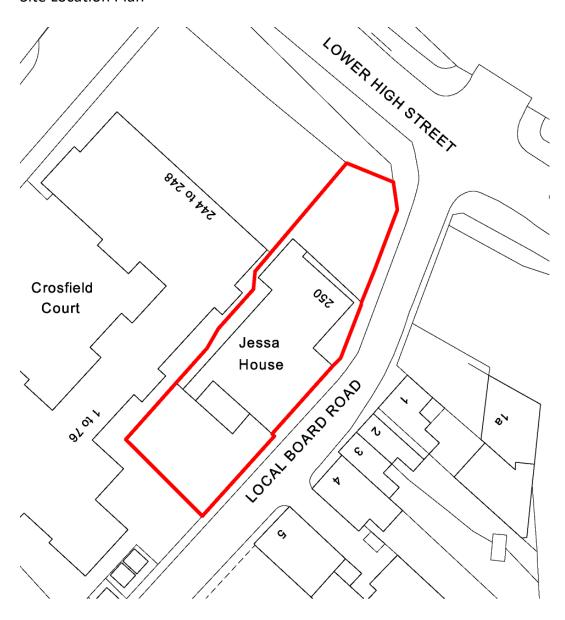


#### Site Location Plan




## South East (Local Board Road facing) Elevation




## North East (Local Board Road facing) Elevation



### South West (rear) Elevation



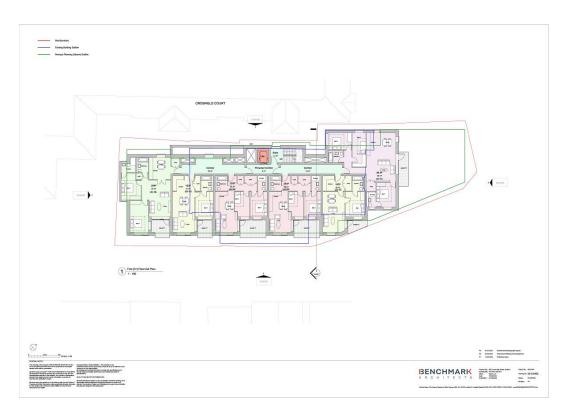
## North West (rear) Elevation



## **Ground Floor Plan**



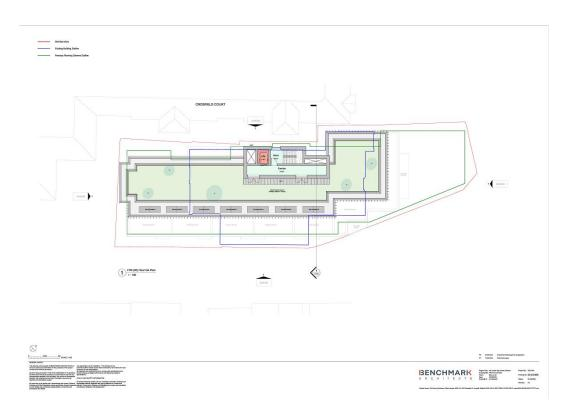
#### First Floor Plan



#### Fourth Floor Plan



### **Roof Plan**



# CGI from Lower High Street



CGI from Local Board Road



# Cross section. Local Board Road to left. Crosfield Court to Right.

